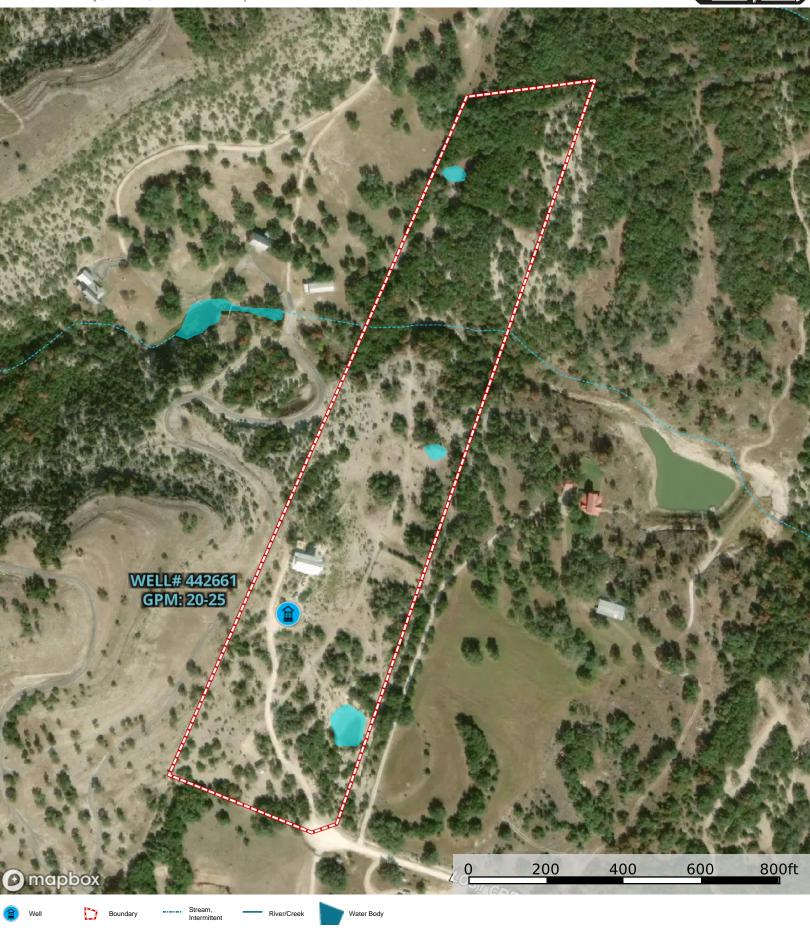
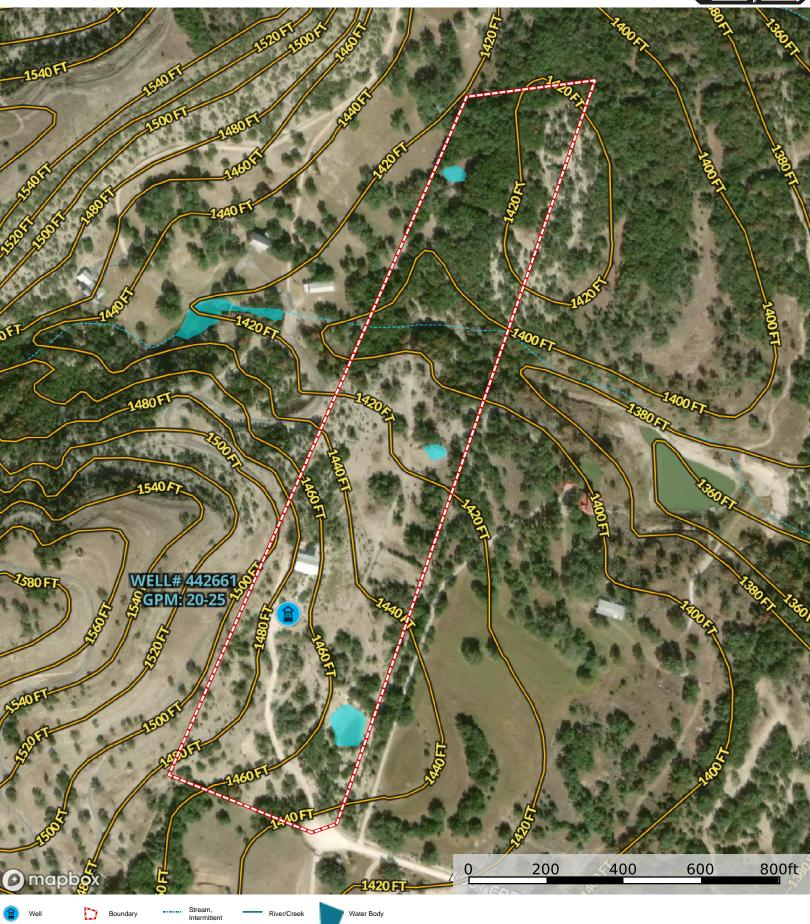
Hilltop Serenade - 175 Lost Creek, Wimberley, TX

Blanco County, Texas, 17.44 AC +/- | AERIAL

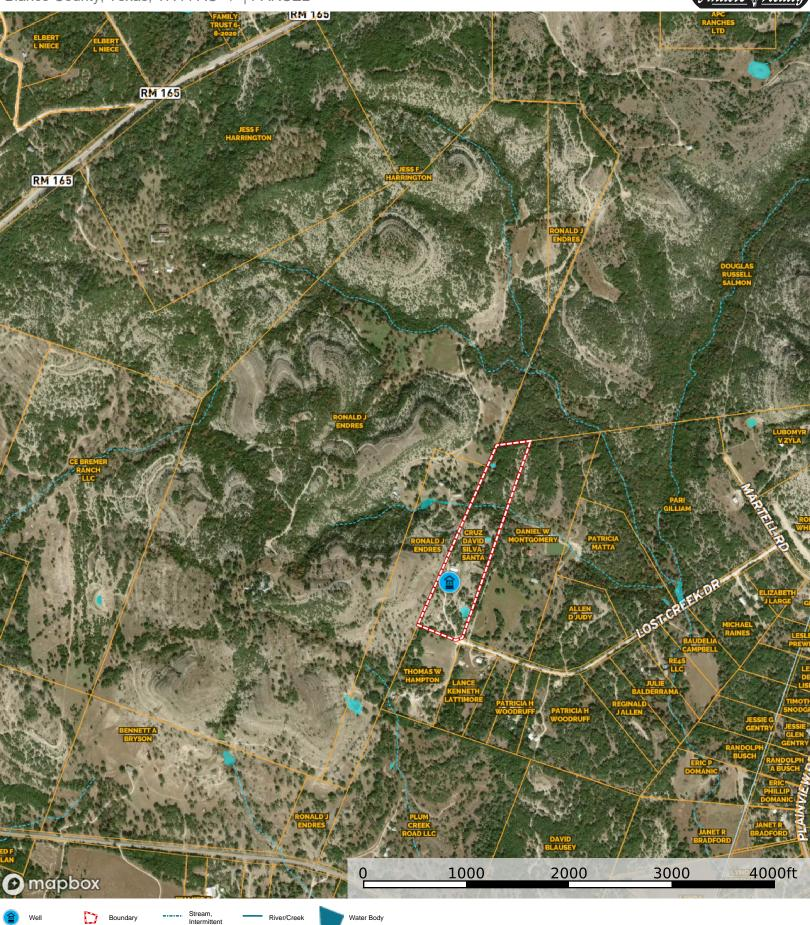












STATE OF TEXAS WELL REPORT for Tracking #442661

Owner: Owner Well #: No Data **David and Bertha Silva**

Address: 175 Lost Creek / Hill Country Ranches Grid #: 57-62-3

Wimberley, TX 78676

175 Lost Creek / Hill Country Ranches Well Location:

Wimberley, TX 78676

Latitude:

30° 07' 09" N

590

Longitude: 098° 16' 39" W

Well County: **Blanco** Elevation: No Data

Type of Work: **New Well** Proposed Use: **Domestic**

Drilling Start Date: 2/11/2017 Drilling End Date: 2/11/2017

Diameter (in.) Top Depth (ft.) Bottom Depth (ft.) Borehole: 9 0 50 6.25

Drilling Method: Air Rotary

Borehole Completion: Straight Wall and Cased

Top Depth (ft.) Bottom Depth (ft.) Description (number of sacks & material) Annular Seal Data: -1 50 5 Cement 2 Bentonite Gelclay Bags/Sacks

50

Seal Method: Hand Mixed Distance to Property Line (ft.): 750

Sealed By: Driller Distance to Septic Field or other

> concentrated contamination (ft.): Unknown Distance to Septic Tank (ft.): Unknown

> > Method of Verification: Well Drilled First /

Owner

Surface Sleeve Installed Surface Completion: **Surface Completion by Driller**

Water Level: No Data

Packers: Burlap at 50 ft.

> Burlap at 450 ft. Plastic at 450 ft. Burlap at 470 ft. Plastic at 470 ft.

Type of Pump: **Submersible**

Well Tests: Jetted / Estimated Yield: 20-25 GPM Water Quality:

Strata Depth (ft.)	Water Type	
365 - 565	Mid Trinity	

Chemical Analysis Made: No

Did the driller knowingly penetrate any strata which contained injurious constituents?: **No**

Certification Data: The driller certified that the driller drilled this well (or the well was drilled under the

driller's direct supervision) and that each and all of the statements herein are true and correct. The driller understood that failure to complete the required items will result in

the report(s) being returned for completion and resubmittal.

Company Information: Associated Drilling Inc

PO Box 673

Dripping Springs, TX 78620

Driller Name: James Benoit License Number: 4064

Comments: Hunt Well Service B-P GCD # 20170011

Lithology: DESCRIPTION & COLOR OF FORMATION MATERIAL

Bottom (ft.) Description Top (ft.) 0 10 white chalk 10 110 blue lime 110 115 blue clay 115 310 blue lime 310 355 tan lime 355 365 blue lime and clay tan white limestone 365 490 490 525 tan limestone (h2o) 525 565 gray and brown limestone 565 590 gray shale

Casing: BLANK PIPE & WELL SCREEN DATA

Dla (in.)	Туре	Material	Sch./Gage	Top (ft.)	Bottom (ft.)
4.5	Blank	New Plastic (PVC)	sdr17	-3	470
4.5	Screen	New Plastic (PVC)	sdr17 0.032	470	550
4.5	Blank	New Plastic (PVC)	sdr17	550	590

IMPORTANT NOTICE FOR PERSONS HAVING WELLS DRILLED CONCERNING CONFIDENTIALITY

TEX. OCC. CODE Title 12, Chapter 1901.251, authorizes the owner (owner or the person for whom the well was drilled) to keep information in Well Reports confidential. The Department shall hold the contents of the well log confidential and not a matter of public record if it receives, by certified mail, a written request to do so from the owner.

Please include the report's Tracking Number on your written request.

Texas Department of Licensing and Regulation P.O. Box 12157 Austin, TX 78711 (512) 334-5540