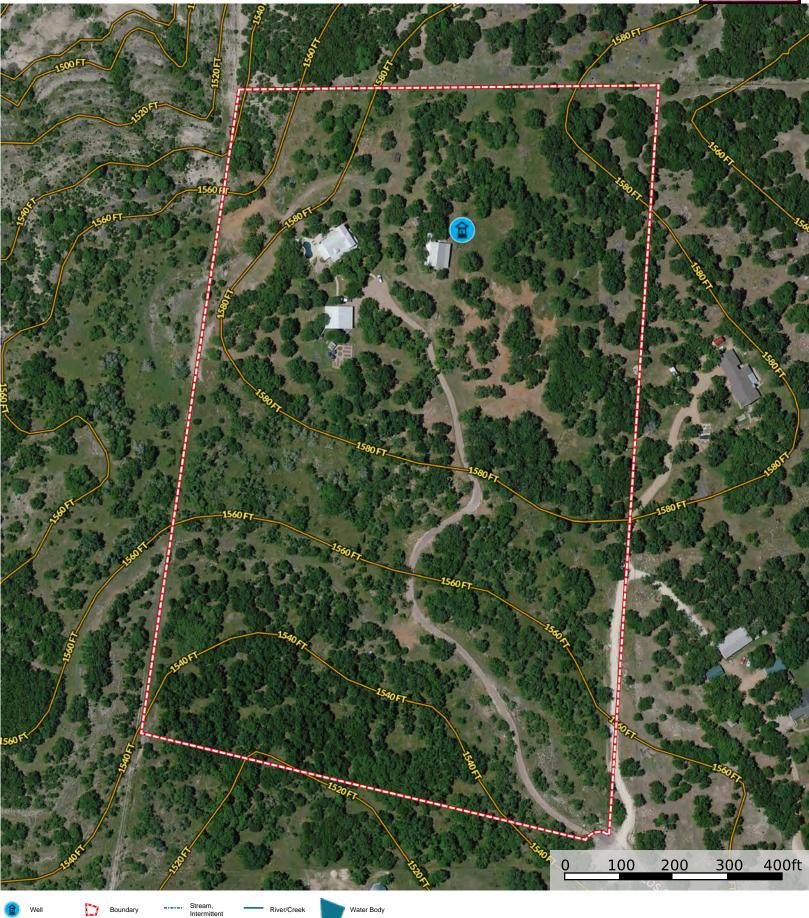
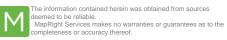
1161 Las Colinas Drive

Blanco County, Texas, 25.63 AC +/-



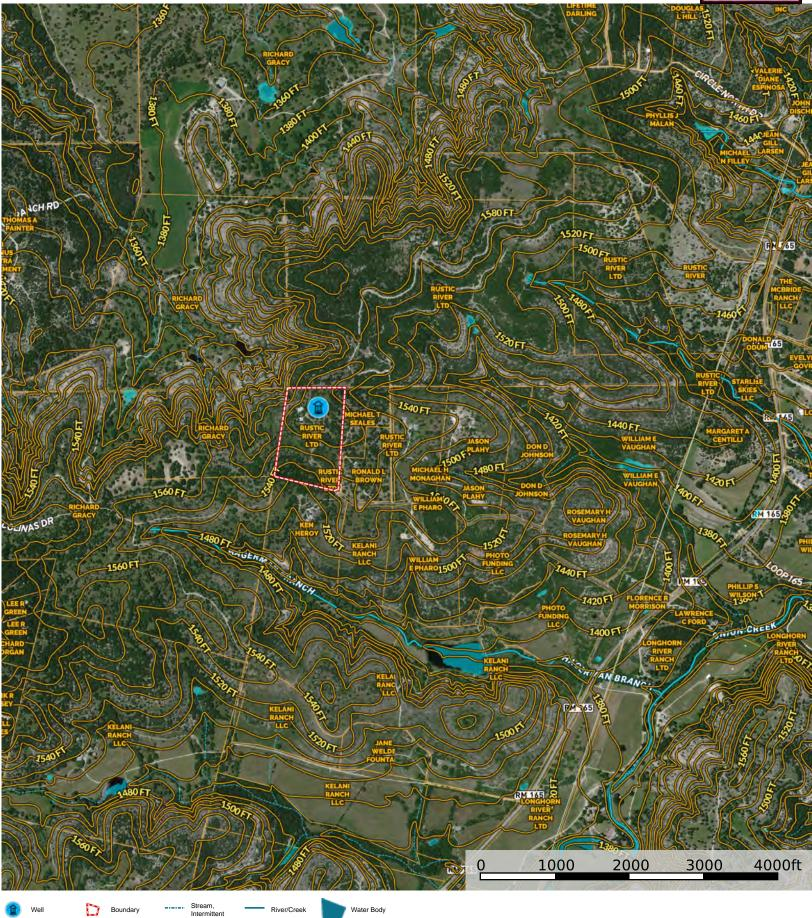




1161 Las Colinas Drive

Blanco County, Texas, 25.63 AC +/-







STATE OF TEXAS WELL REPORT for Tracking #8439

Owner Well #: Owner: **TOM FISCHER**

Address: **825 HIDDEN LANE** Grid #: 57-54-9

EXCELSIOR, MN 55331

Latitude: 30° 09' 49" N Well Location: LAS COLINAS TRACT 6

> **BLANCO, TX 78606** Longitude: 098° 15' 54" W

Well County: **Blanco** Elevation: No Data

Type of Work: **New Well** Proposed Use: **Domestic**

Drilling Start Date: 6/13/2002 Drilling End Date: 6/14/2002

Diameter (in.) Top Depth (ft.) Bottom Depth (ft.) Borehole: 0 30 8.62

6.75 705 30 Air Hammer

Borehole Completion: Straight Wall

Drilling Method:

Top Depth (ft.) Bottom Depth (ft.) Description (number of sacks & material) Annular Seal Data: 0 50 3

Seal Method: GRAVITY CEMENTED Distance to Property Line (ft.): No Data

Sealed By: Driller Distance to Septic Field or other

concentrated contamination (ft.): 200

Distance to Septic Tank (ft.): No Data

Method of Verification: ESTIMATED

Surface Completion: **Surface Sleeve Installed**

Water Level: **520 ft.** below land surface on **2002-06-14** Measurement Method: Unknown

Packers: POOR BOY 50'

Type of Pump: No Data

Well Tests: Jetted Yield: 30 GPM Water Quality:

585, 620, 638, 650	1500 TDS, 90 GRAINS	
Strata Depth (ft.)	Water Type	

Chemical Analysis Made: Yes

Did the driller knowingly penetrate any strata which

contained injurious constituents?: No

Certification Data: The driller certified that the driller drilled this well (or the well was drilled under the

driller's direct supervision) and that each and all of the statements herein are true and correct. The driller understood that failure to complete the required items will result in

the report(s) being returned for completion and resubmittal.

Company Information: L & L DRILLING CO.

DRAWER 217 HYE, TX 78635

Driller Name: GREGORY A. SMITH License Number: 1595

Comments: No Data

Lithology: DESCRIPTION & COLOR OF FORMATION MATERIAL

Casing: BLANK PIPE & WELL SCREEN DATA

From (ft) To (ft) Description	Di
0 1 BROWN TOPSOIL	
1 19 WHITE & YELLOW LIMESTONE & CALICHE	5
19 53 GRAY CLAY & SHALE WITH LIMESTONE	5
LAYERS	
53 71 BROWN & YELLOW LIMESTONE	
71 161 GRAY LIMESTONE WITH CLAY LAYERS	
161 207 GRAY CLAY & SHALE	
207 687 GRAY LIMESTONE WITH CLAY LAYERS	
687 705 GRAY CLAY	
585 605 WATER 1 GPM	
620 625 WATER 8 GPM	
638 643 WATER 10 GPM	
650 651 WATER 11 GPM	

Dia. (in.)	New/Used	Type	Setting From/To (ft.)			
, ,						
8 NEW STEEL SOLID +1 15 .156						
5 NEW PLASTIC SOLID +2 570 .265						
5 NEW PLASTIC SLOTTED 570 705 .265						

IMPORTANT NOTICE FOR PERSONS HAVING WELLS DRILLED CONCERNING CONFIDENTIALITY

TEX. OCC. CODE Title 12, Chapter 1901.251, authorizes the owner (owner or the person for whom the well was drilled) to keep information in Well Reports confidential. The Department shall hold the contents of the well log confidential and not a matter of public record if it receives, by certified mail, a written request to do so from the owner.

Please include the report's Tracking Number on your written request.

Texas Department of Licensing and Regulation P.O. Box 12157 Austin, TX 78711 (512) 334-5540